Approaching 2017

Chesapeake Bay TMDL
Milestones, Progress, Mid-point
Assessment and the Phase 3
Watershed Implementation Plan

August 8, 2016

James Davis-Martin Chesapeake Bay Program Manager Department of Environmental Quality

Mid-Point Assessment

Phase 6 Model Development

- New Land Cover Classes and Data
- Conowingo Infill
- Climate Change

BMP Updates

- Agricultural Nutrient Management
- Manure Technologies
- Cropland Irrigation Management
- Oyster Restoration/Aquaculture
- Urban Tree Planting/Expanded Tree Canopy

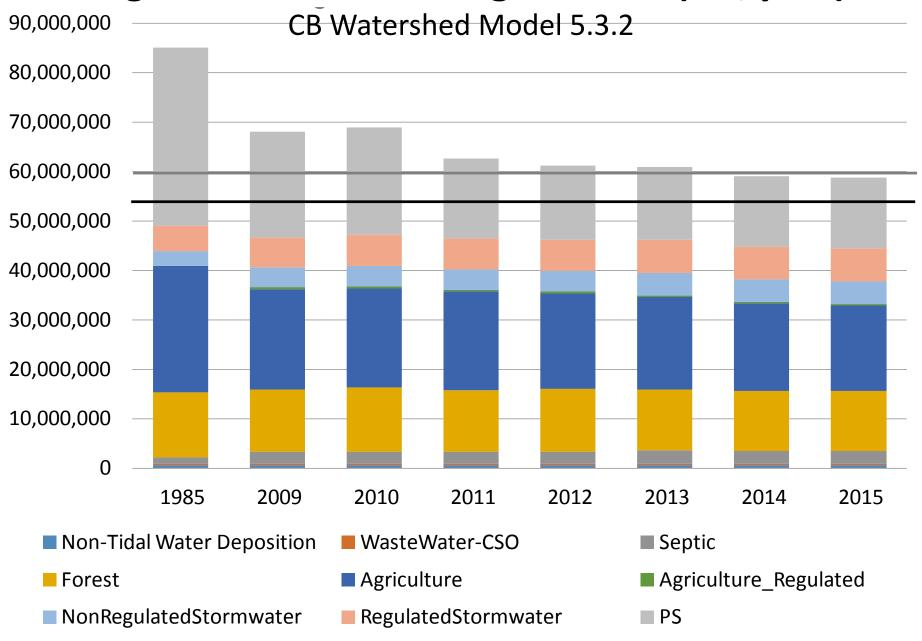
2017 60% Target

Evaluated using 2017 progress in current model

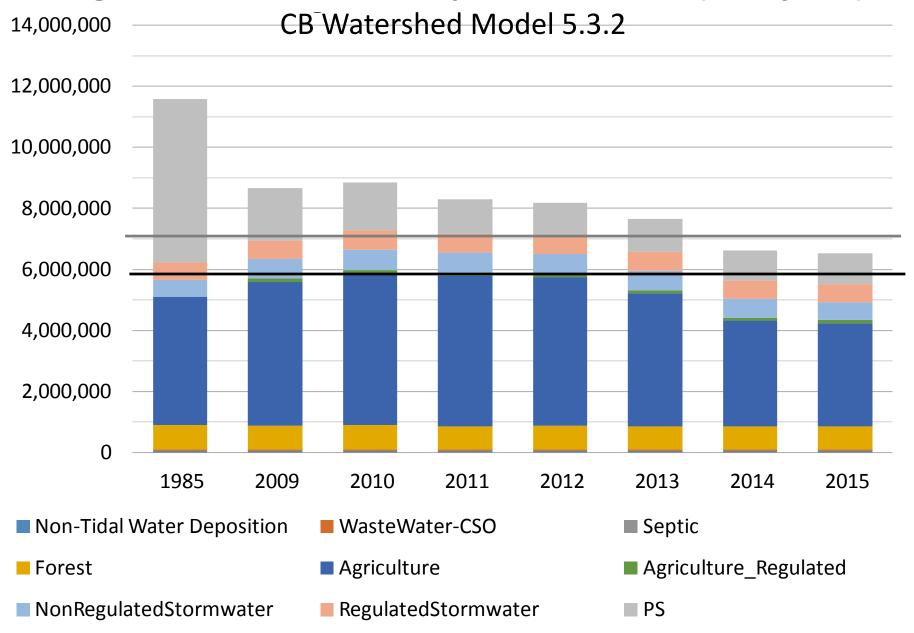
WIP 3

 Expectations, local planning targets and schedule still being developed

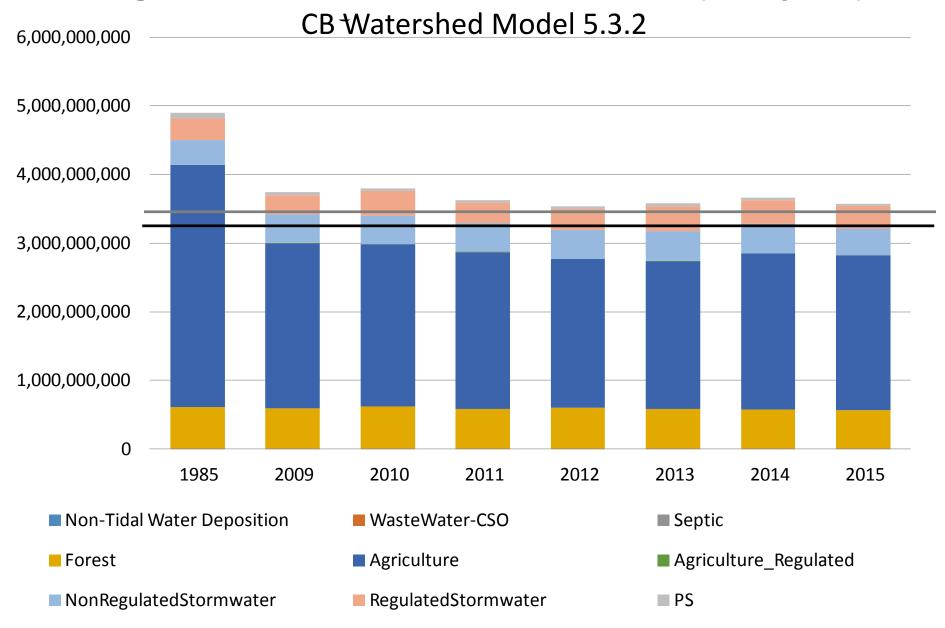
Virginia Delivered Nitrogen Loads (lbs/year)



Virginia Delivered Phosphorus Loads (lbs/year)



Virginia Delivered Sediment Loads (lbs/year)



2016-2017 Milestones Highlights

AGRICULTURE

- Continue Implementation of 100% livestock exclusion cost share
- Develop Resource Management Plans (RMPs) on at least 10,000 acres each year

STORMWATER

- Reissued 6 Hampton Roads Phase I MS4 permits
- Roll out the new Virginia Conservation Assistance Program (VCAP) for residential scale best management practices
- Complete development of fertilizer sales data tracking system

OTHER

- Promulgate nonpoint source nutrient credit certification regulations
- Develop 1-meter resolution land cover data
- Develop a strategy for engaging local governments in the final phase of restoration planning
- Verification program implementation
- DEQ BMP Warehouse

Current Schedule

All Phase 6 data inputs due (except land use) September 30, 2016

Rolling local review of the Phase 6 land use data 2016 October-early Nov 2016

Final Phase 6 land use dataset due December 1, 2016

EPA releases draft 3 expectations for Phase III WIPs January 2017

Final calibration of Phase 6 Model January - March 2017

Final recommendations on approaches for local area targets March 2017

Partnership fatal-flaw review of final Phase 6 Model March-May 2017

EPA releases final expectations for Phase III WIPs April 2017

Release of final Phase 6 Model **June 2017**

EPA releases draft4 Phase III WIP Planning Targets **June 2017**

EPA releases final Phase III WIP Planning Targets <u>December 2017</u>

Draft Phase III WIPs due to EPA August 2018

EPA feedback on draft Phase III WIPs October 2018

Final Phase III WIPs due to EPA <u>December 2018</u>

Local Role in WIP 3

- Engage in WIP 3 planning effort
- Develop local water quality strategies
- Meet permit and regulatory requirements
- Report and verify implemented practices
- Look for opportunities within existing planning, budgeting and public works
- Take advantage of funding opportunities
- Look for opportunities to achieve multiple co-benefits
 - Flood Mitigation
 - Expanded Tree Canopy
 - Open Space Conservation
 - Carbon Sequestration
 - Increased Property Values
 - Support Local Businesses
 - Create Local Jobs
- o Improve Local Water Quality

Contact Info

James Davis-Martin, 804-698-4298
 james.davis-martin@deq.virginia.gov

Joan Salvati, 804-698-4230

<u>joan.salvati@deq.virginia.gov</u>